PROJECT TYPE Sidewalk **APPROXIMATE LENGTH 700 If** COST ESTIMATE \$480,000

#### APPLICANT PROBLEM

None

#### **APPLICANT SOLUTION**

Funding is intended to provide a safe pedestrian connection between NW 85th and NW 90th, utilizing and improving the existing pedestrian pathway between NW 89th and NW 90th. This project, through a neighborhood petition, proposed a walkway developed along 18 NW between NW 85 & NW 89. Developing this walkway on 17 Ave NW (NW 85 to NW 89) may be a reasonable alternative.




LEGEND:

PROPOSED SIDEWALK REPAIR

BUS STOP

# #2010-3 18<sup>th</sup> Avenue NW between NW 85<sup>th</sup> St and NW 89<sup>th</sup> St



Bridging the Gap Neighborhood Street Fund





### SEATTLE DEPARTMENT OF TRANSPORTATION (SDOT) REVIEW

18th Ave NW - Widen the existing 20' roadway by 3', install a new curb, 5' planting strip and 6' sidewalk on the east side of 18th Ave NW.

#### Constructability

-There is no existing drainage system and constructing a new one will be a considerable portion of the project cost.

-Grades are flat in the area and tying into existing driveways and frontage improvements will need to be thoroughly considered during design.

-There are some trees in the existing right-of-way.

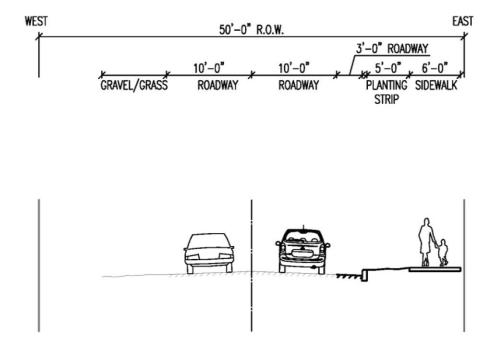
-Power poles will generally be located within the proposed planting strip, but may be an issue at some locations.

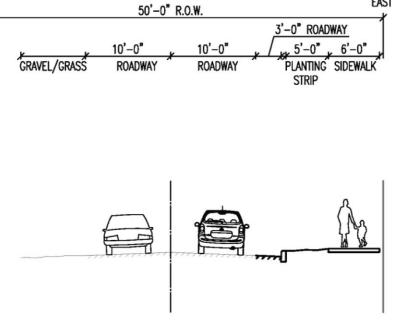
#### **Community Issues**

-Outreach to the community will be needed, mainly because work will be occurring along the frontage of people's homes. -Some trees, fences and driveway parking may be impacted.

#### Benefits

-Improves pedestrian safey and access along the street. -Improves pedestrian access to/from transit stops on NW 85th Street -Improves pedestrian access to the schools on 90<sup>th</sup> (via the existing pathway on 17<sup>th</sup> Ave NW between NW 89<sup>th</sup> and 90<sup>th</sup> Streets). - Provides landscaped buffer between pedestrians and vehicles and clearly defines the parking area with a curb. -Improves environment by adding planting area and street trees.





181H AVE NW - NW 851H ST TO NW 901H ST - SECTION SCALE 1/8" = 1'- 0"



Existing condition on 18<sup>th</sup> Ave NW

## #2010-3 18<sup>th</sup> Avenue NW between NW 85<sup>th</sup> St and NW 89<sup>th</sup> St



Pathway on 17<sup>th</sup> Ave NW between NW 89<sup>th</sup> and 90<sup>th</sup> Streets

Bridging the Gap Neighborhood Street Fund



